THE VELIGER
© CMS, Inc., 1990

1 do proping

The Veliger 33(3):272-285 (July 2, 1990)

New Species of Late Cretaceous Cypraeacea (Mollusca: Gastropoda) from California and Mississippi, and a Review of Cretaceous Cypraeaceans of North America

by

LINDSEY T. GROVES

Malacology Section, Natural History Museum of Los Angeles County, 900 Exposition Boulevard, Los Angeles, California 90007, USA

Abstract. Cypraeacean mollusks are rare in Cretaceous deposits of North America. Only 15 species are recognized, of which four are new and are described herein. Six species of Palaeocypraea s.s. have been previously described, and Palaeocypraea (P.) fontana (Anderson, 1958) from the Lower Cretaceous (uppermost Lower Albian), Budden Canyon Formation, Shasta County, California, is the earliest known cypraeacean from the Western Hemisphere. Bernaya s.s. is represented by two species and Bernaya (Protocypraea) comprises five species. Eocypraea s.s. is represented by two species.

New species described herein are as follows: Bernaya (B.) crawfordcatei from the Upper Cretaceous (Campanian/Maastrichtian), Point Loma Formation, San Diego County, California; Bernaya (Protocypraea) mississippiensis from the Upper Cretaceous (Campanian), Coffee Formation, Lee County, Mississippi; B. (P.) rineyi from the Upper Cretaceous (Campanian/Maastrichtian), Point Loma Formation, San Diego County, California; and Eocypraea (E.) louellae from the Upper Cretaceous (Turonian), Yolo Formation, Yolo County, California. Eocypraea (E.) louellae is the earliest known ovulid from the Western Hemisphere.

INTRODUCTION

Four new species of cypraeacean gastropods, rare in Cretaceous deposits of North America, are described from localities in San Diego and Yolo counties, California, and Lee County, Mississippi (Figure 1). Two of the new species are from the Upper Cretaceous (Campanian/Maastrichtian), Point Loma Formation (Rosario Group), near Carlsbad, northern San Diego County, southern California; the third is from the Upper Cretaceous (Turonian), Yolo Formation of the Great Valley Series, Yolo County, northern California. A fourth new species is from the Upper Cretaceous (Campanian), Coffee Formation (Selma Group), Lee County, northeastern Mississippi. This paper describes and illustrates these new species as well as illustrating and providing a brief synopsis of the previously described North American cypraeacean species.

Historical Review

The first cypraeacean species described from the Cretaceous of North America was Cypraea mortoni Gabb, 1860. Cypraea squyeri Campbell, 1893, from Montana and a similar species, Cypraea suciensis Whiteaves, 1895, from Sucia Island, Washington, were subsequently described. SCHILDER (1932) separated species from Alabama and New Jersey, both previously considered to be Cypraea mortoni, and proposed Palaeocypraea burlingtonensis for the New Jersey species. In a survey of the Navarro Group of Texas, STEPHENSON (1941) described two new species: Cypraea nuciformis and Cypraea gracilis (Cypraea gracilis Stephenson, preoccupied, was subsequently renamed Cypraea corsicanana Stephenson, 1948). Ingram (1942, 1947a, b) included Cretaceous species in his reviews of North American fossil and living cypraeaceans. Anderson (1958)

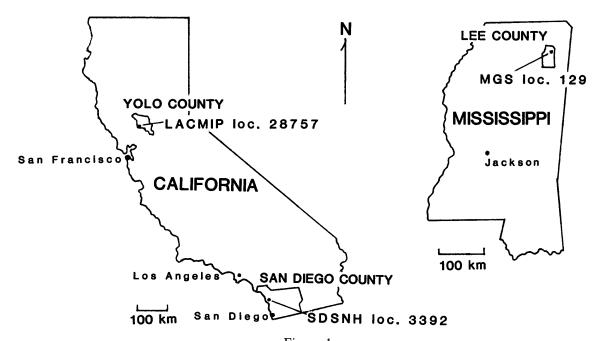


Figure 1

Index maps showing locations of type localities of new species of Cretaceous cypraeids described herein. Localities listed are described in the Appendix—Localities Cited.

described Cypraea gualalaensis, Cypraea berryessae, and Cypraea fontana from northern California. Anderson also introduced the name Cypraea argonautica for a specimen from Oregon he had previously identified as Erato veraghoorensis Stoliczka, 1867. Most recently, Cypraea grooti Richards & Shapiro, 1963, was described from northern Delaware.

Cypraeacean Biogeography

Recent cypraeaceans have their greatest diversity and abundance in warm tropical oceans; warm temperate seas seldom support more than a single species. Cretaceous species ranged as far north as San Juan County, Washington (49°45′N) in North America and Valkenburg, The Netherlands (50°52′N) in Europe. The Cretaceous distribution of cypraeaceans supports the concept of both broad tropical and subtropical to warm-temperate climatic belts (SOHL, 1971).

Mesozoic Cypraeacean Paleontology

The earliest known cypraeaceans, Palaeocypraea (P.) tithonica (Stefano, 1882) and Bernaya (B.) gemmellaroi (Stefano, 1882), are from Upper Jurassic (Tithonian) strata near Termini Imerese, Sicily, Italy. Cretaceous cypraeaceans have been found in Europe, India, South Africa, Iran, North America, and Brazil (SCHILDER & SCHILDER, 1971). SCHILDER & SCHILDER (1971) recognize 69 species of Cretaceous cypraeaceans, 43 of which are from uppermost Cretaceous (Campanian through Maastrichtian)

strata, the cypraeacean Mesozoic peak in terms of both numbers of species and geographic distribution.

Genera and subgenera found in North America are Palaeocypraea s.s., Bernaya s.s., Bernaya (Protocypraea), and Eocypraea s.s. (Figure 2). Palaeocypraea is known from Upper Jurassic (Tithonian) through Upper Paleocene (Thanetian) strata in Europe, South Africa, North America, and Brazil (SCHILDER & SCHILDER, 1971). In the North American Cretaceous it is represented by six species. Bernaya s.s. is known from Upper Jurassic (Tithonian) through Lower Oligocene (Lattorfian) strata in Europe, India, Iran, North America, and Brazil (SCHILDER & SCHILDER, 1971). Two species, one of them new, are found in the North American Cretaceous. Bernaya (Protocypraea) is known from Lower Cretaceous (Barremian) to Recent and is found in Europe, India, Iran, and western North America. Protocypraea is represented by a single living species, Bernaya (Protocypraea) teulerei Cazenavette, 1846 (=Cypraea leucostoma Gaskoin, 1843, non Gmelin, 1791; =B. (P.) hidalgoi (Shaw, 1909)) from the Gulf of Oman. Bernaya (P.) is represented by five species in the Cretaceous of North America, two of which are new. Eocypraea s.s. is known from Upper Cretaceous (Cenomanian) through Lower Oligocene (Lattorfian) strata in Europe, India, Iran, New Zealand, South Africa, Indonesia, North America, and South America (SCHILDER & SCHILDER, 1971). Two species of Eocypraea s.s., one of them new, are from the Cretaceous of North America.

Abbreviations used for institutional catalogue and lo-

PERIOD	ЕРОСН	AGE	PICKS (Ma)	PACIFIC COAST	WESTERN INTERIOR AND GULF COAST	ATLANTIC COAST
CRETACEOUS	LATE	MAASTRICHTIAN	74.5 	B. (B.) crawfordcatel B. (P.) gualalaensis B. (P.) rineyl	E. mortoni P. corsicanana P. nuciformis P. squyeri	P. grooti
		CAMPANIAN SANTONIAN CONIACIAN		P. suciensis	B. (P.) mississippiensis	B. (B.) burlingtonensis
		TURONIAN		E. louellae B. (P.) argonautica B. (P.) berryessae		
		CENOMANIAN				
	EARLY	ALBIAN		P. fontana		
		APTIAN NEOCOMIAN	119.0			

Figure 2

Relative chronologic and geographic distribution of North American Cretaceous cypraeids. Picks (Ma) = Radiometric dates (not to scale) from Geological Society of America, Decade of North American Geology [DNAG] time scale.

cality numbers are as follows: ANSP, Academy of Natural Sciences of Philadelphia; CAS, California Academy of Sciences, San Francisco; CIT, California Institute of Technology (collection now at LACMIP); GSC, Geological Survey of Canada, Ottawa; LACMIP, Los Angeles County Museum of Natural History; MGS, Mississippi Geological Survey, Jackson; SDSNH, San Diego Society of Natural History; USGS, United States Geological Survey, Washington; and USNM, National Museum of Natural History, Smithsonian Institution, Washington.

Measurement parameters are defined as follows: length = greatest distance between anterior and posterior ends; width = greatest distance between lateral margins; and height = greatest distance between base and dorsum.

STRATIGRAPHY

Point Loma Formation

The type section for the Point Loma Formation (KENNEDY & MOORE, 1971:711-713) is at Point Loma, San Diego County, California. Its stratigraphic position is near the Campanian/Maastrichtian boundary based upon benthic foraminifera (SLITER, 1968) and mollusks (BANNON et al., 1989). A magnetic reversal in the Point Loma Formation at La Jolla, California, suggests that the formation is mainly early Maastrichtian in age (BANNON et al., 1989). Strata at Carlsbad, California, have been correlated with the Point Loma and La Jolla sections (SLITER, 1968). The mollusks at Carlsbad suggest a more near-shore environment for the Carlsbad strata than for much of the Point Loma and La Jolla strata. Diagnostic molluscan species common to all three areas—e.g., Baculites Iomaensis Anderson, 1958, Pachydiscus (Neodesmoceras) catarinae (Anderson & Hanna, 1935), and Perissitys colocara Popenoe & Saul, 1987—suggest that these sections are of equivalent age. Calcareous nannofossils, benthic foraminifera, and palynomorphs from Carlsbad also suggest a Campanian to Maastrichtian age (M. V. FILEWICZ et al., 1989, personal communication). A 17-m thick section of the Point Loma Formation near Carlsbad consists of shale and interbedded sandstones that contain a diverse and locally rich molluscan fauna (LOCH, 1989). Fossils in the deposit represent a distinct inner shelf assemblage in water less than 140 m deep (SLITER, 1968).

Yolo Formation

The Upper Cretaceous (Turonian), Yolo Formation of Kirby (1943:285–287) was named for extensive exposures along the west side of the Sacramento Valley in Yolo County, northern California. Petrologic evidence suggests that the randomly interbedded mudstones, shales, and sandstones of the Yolo Formation were deposited as basinplain turbidite deposits within the Great Valley forearc basin sequence (INGERSOL et al., 1977).

Coffee Formation

The Coffee Formation of the Selma Group was named by SAFFORD (1864:361–363) for exposures at Coffee Landing, Hardin County, Tennessee. Sandstone units in the Tupelo Tongue of the Coffee Formation demonstrate a cyclical sedimentation pattern related to four periods of delta progadation and abandonment (Dockery & Jennings, 1988). Excavations within the last 15 yr in northeastern Lee County, Mississippi, have exposed very fossiliferous sections of the Upper Cretaceous (Campanian), Coffee Formation (Dockery, 1988).

MATERIALS AND METHODS

Thirty-one cypraeacean specimens from the San Diego Society of Natural History, Invertebrate Paleontology collection were borrowed for this project. Two undescribed and one previously described species were determined. A subsequent search of the Los Angeles County Museum of

Natural History, Invertebrate Paleontology collection yielded an additional undescribed species, two specimens of Bernaya (Protocypraea) argonautica, and two cypraeacean fragments of undetermined generic affinity. A fourth undescribed species was borrowed from the Mississippi Geologic Survey. Undescribed specimens were compared to the holotypes of all previously described North American species, which are figured herein for comparison. Comparisons were also made with published illustrations of species from regions other than North America. Matrix from the apertures of several specimens was carefully removed with permission of the lending institutions.

SYSTEMATICS

The classification herein follows that of SCHILDER & SCHILDER (1971) with the exception of the Recent southwestern Australian species Bernaya catei Schilder, 1963. BURGESS (1970, 1985) and WALLS (1979) correctly placed B. catei in synonymy with Zoila (Zoila) venusta (Sowerby, 1846) based upon similar anatomical and radular characteristics. The genus Zoila of JOUSSEAUME (1884), which ranges from the Lower Miocene to the Recent of Australia, India, Indonesia, and Tasmania, may be a descendant of Bernaya (WENZ, 1941).

SYSTEMATIC PALEONTOLOGY

Superfamily Cypraeacea Rafinesque, 1815
Family Cypraeidae Rafinesque, 1815
Subfamily Bernayinae Schilder, 1927
Genus *Palaeocypraea* Schilder, 1928

Type species: Cypraeacites spiratus Schlotheim, 1820, by original designation. Lower Paleocene (Danian), Faxe, Denmark.

Diagnosis: Shell small to medium in size, elongated, spire broad and partially covered, aperture wide with deep terminal canals and fine dentition, fossula broad, concave, and smooth.

Subgenus Palaeocypraea s.s.

Palaeocypraea (Palaeocypraea) corsicanana (Stephenson, 1948)

Figures 3, 4)

Cypraea gracilis STEPHENSON, 1941:314–315, pl. 59, figs. 12–13. Not Cypraea gracilis Gaskoin, 1848.

Cypraea corsicanana STEPHENSON, 1948:642 [new name for Cypraea gracilis Stephenson, 1941].

Palaeocypraea (Palaeocypraea) squyeri corsicanana (Stephenson, 1948: SCHILDER & SCHILDER, 1971:25, 107.

Type material: Holotype, USNM 20894. The holotype measures 14.2 mm in length, 10 mm in width, and 7.8 mm in height.

Type locality: USGS loc. 518, near Postoak Creek, north edge of Corsicana, Navarro County, Texas. Upper Cretaceous (Maastrichtian), Nacatoch Sand, Navarro Group.

Remarks: Palaeocypraea squyeri (Campbell, 1893) has deeper terminal canals and is more elongate than Palaeocypraea corsicanana, and should be considered a separate species.

Palaeocypraea (Palaeocypraea) fontana (Anderson, 1958)

(Figures 5, 6)

Cypraea fontana Anderson, 1958:177, pl. 21, figs. 15, 16. Palaeocypraea (Palaeocypraea) korycanensis fontana (Anderson, 1958): Schilder & Schilder, 1971:25, 116.

Type material: Holotype, CAS 1345.04. The holotype measures 27.8 mm in length, 16.8 mm in width, and 11.1 mm in height.

Type locality: CAS loc. 1345, Texas Springs, 3.2 km east of Horsetown, on road leading to Centerville, Shasta County, California. Lower Cretaceous (uppermost lower Albian) (L. R. Saul, 1989, personal communication), Budden Canyon Formation.

Remarks: Palaeocypraea korycanensis (Weinzettl, 1910) from Korycany, Czechoslovakia, is more elongate and less globose than Palaeocypraea fontana (Anderson, 1958) and is considered a separate species. Palaeocypraea fontana is the earliest cypraeacean found in the Western Hemisphere.

Palaeocypraea (Palaeocypraea) grooti (Richards & Shapiro, 1963)


(Figures 7, 8)

Cypraea grooti RICHARDS & SHAPIRO, 1963:12, pl. 4, fig. 3ac; RICHARDS, 1968:140; OWENS et al., 1970:45. Palaeocypraea (Palaeocypraea) squyeri grooti (Richards & Shapiro, 1963): SCHILDER & SCHILDER, 1971:25, 120.

Type material: Holotype, ANSP 30838. The holotype measures 17.5 mm in length, 10.1 mm in width, and 7.9 mm in height.

Type locality: Station 6 of GROOT et al. (1954), Biggs Farm, south bank Chesapeake and Delaware Canal, 2.41 km east of crossing of U.S. Highway 13 and the canal at St. Georges, New Castle County, Delaware. Upper Cretaceous (lower Maastrichtian), Mt. Laurel-Navesink Formation.

Remarks: Represented by a single poorly preserved internal mold that does not resemble *Palaeocypraea squyeri* (Campbell, 1893). *Palaeocypraea grooti* is more globose and less elongate than *P. squyeri* and, although treated as a subspecies of the latter by SCHILDER & SCHILDER (1971: 25), they are considered separate species.



Palaeocypraea (Palaeocypraea) nuciformis (Stephenson, 1941)

(Figures 9, 10)

Cypraea nuciformis STEPHENSON, 1941:314, pl. 59, figs. 8 (holotype), 10-11 (paratypes).

Palaeocypraea (Palaeocypraea) suecica nuciformis (Stephenson, 1941): Schilder & Schilder, 1971:25, 138.

Type material: Holotype, USNM 76988, and two paratypes, USNM 21007. The holotype measures 24 mm in length, 18.1 mm in width, and 14.7 mm in height.

Type locality: USGS loc. 761, in the vicinity of Kaufman, Kaufman County, Texas. Upper Cretaceous (Maastrichtian), Nacatoch Sand, Navarro Group.

Remarks: The holotype and two paratypes are from the same locality. *Palaeocypraea nuciformis* has a wider aperture and is more globose than *P. suecica* Schilder, 1928, from Denmark and they are considered separate species.

Palaeocypraea (Palaeocypraea) squyeri (Campbell, 1893)

(Figures 11, 12)

Cypraea squyerii Campbell, 1892:50-51, nomen nudum. Cypraea squyeri Campbell, 1893:52, pl. 2, figs. 1, 2; Ingram, 1942:16, pl. 3, figs. 3, 4; Ingram 1947a:59-60, pl. 2, figs. 11, 12; Ingram, 1947b:13; Richards, 1968:190. Palaeocypraea squyeri (Campbell, 1893): Schilder, 1932: 110.

Palaeocypraea (Palaeocypraea) squyeri (Campbell, 1893): SCHILDER & SCHILDER, 1971:25, 157.

Type material: Holotype, ANSP 13536. The holotype measures 20.1 mm in length, 11 mm in width, and 8.9 mm in height.

Type locality: Near Mingusville (now Wibaux), Dawson County (now in Wibaux County), Montana. Upper Cretaceous (Maastrichtian), Fox Hills Formation.

Remarks: This species is represented only by the well preserved holotype. *Palaeocypraea squyeri* is similar to *P. suciensis* (Whiteaves, 1895), but is more elongate and has

a shallower posterior terminal canal than the latter, and should be considered a separate species.

Palaeocypraea (Palaeocypraea) suciensis (Whiteaves, 1895)

(Figures 13, 14)

Cypraea suciensis WHITEAVES, 1895:127-128, pl. 3, fig. 5; WHITEAVES, 1903:357; WHITNEY, 1928:154; INGRAM, 1942:16; INGRAM, 1947a:60-61; INGRAM, 1947b:13; BOLTEN, 1965:15.

Palaeocypraea suciensis (Whiteaves, 1895): SCHILDER, 1932:

Palaeocypraea (Palaeocypraea) squyeri suciensis (Whiteaves, 1895): Schilder & Schilder, 1971:25, 160.

Type material: Holotype, GSC 5937. The holotype measures 19.5 mm in length, 11.9 mm in width, and 9.5 mm in height.

Type locality: Sucia Island, San Juan County, Washington. Upper Cretaceous (lower late Campanian), Cedar District Formation, Nanaimo Group.

Remarks: This species is based only on the well preserved holotype. *Palaeocypraea suciensis* differs from *P. squyeri* (Campbell, 1893) by its less elongate shell and deeper posterior terminal canal, and should be considered a separate species.

Genus Bernaya Jousseaume, 1884

Type species: Cypraea media Deshayes, 1835, by original designation. Upper Middle Eocene (Bartonian Stage), Auvers-sur-Oise, Val-d'Oise (northwest of Paris).

Diagnosis: Shell medium to large size, anterior end somewhat carinate, dorsum smooth, spire of medium height and partially covered, aperture wide, sides rounded, anterior and posterior canals deep, fossula smooth, concave, wide.

Subgenus Bernaya s.s.

Diagnosis: Shell more elongate and aperture less sinuous than in *Bernaya* (*Protocypraea*).

Explanation of Figures 3 to 18

Figures 3, 4. Palaeocypraea (Palaeocypraea) corsicanana (Stephenson, 1948), holotype, USNM 20894, from USGS loc. 518, ×2.0. Figures 5, 6. Palaeocypraea (Palaeocypraea) fontana (Anderson, 1958), holotype, CAS 1345.04, from CAS loc. 1345, ×1.3. Figures 7, 8. Palaeocypraea (Palaeocypraea) grooti (Richards & Shapiro, 1963), holotype, ANSP 30838, from station 6 of Groot et al. (1954), ×2.0. Figures 9, 10. Palaeocypraea (Palaeocypraea) nuciformis (Stephenson, 1941), holotype, USNM 76988, from USGS loc. 761, ×1.7. Figures 11, 12. Palaeocypraea (Palaeocypraea) squyeri (Campbell, 1893), holotype, ANSP 13536, from Mingusville (now Wibaux), Montana, ×2.0. Figures 13, 14. Palaeocypraea (Palaeocypraea) suciensis (Whiteaves, 1895), holotype, GSC 5937, from Sucia Island, Washington, ×2.0. Figures 15, 16. Bernaya (Bernaya) burlingtonensis (Schilder, 1932), holotype, ANSP 13537, from Burlington County, New Jersey, ×2.0. Figures 17, 18. Bernaya (Bernaya) crawfordcatei sp. nov., holotype, SDSNH 33998, from SDSNH loc. 3392, ×0.9.

Bernaya (Bernaya) burlingtonensis (Schilder, 1932)

Figures (15, 16)

Cypraea (Aricia) mortoni Gabb, 1860: GABB, 1861:104 [in part]; WHITFIELD, 1892a:120, 291, pl. 15, figs. 1-3; WHITFIELD, 1892b:120, 291, pl. 15, figs. 1-3; WHITNEY, 1928:154. Not Cypraea mortoni Gabb, 1860 [=Eocypraea (E.) mortoni (Gabb), q.v.].

Cypraea mortoni Gabb, 1860: MEEK, 1864:19 [in part]; COOK, 1868:729; JOHNSON, 1905:23; WELLER, 1907:722-723 [in part], pl. 84, figs. 1-2; WHITNEY, 1928:154 [in part]; RICHARDS & RAMSDELL, 1962:47, pl. 53, fig. 9, pl. 64, fig. 6. Not Cypraea mortoni Gabb, 1860.

Palaeocypraea burlingtonensis SCHILDER, 1932:111 [new name for Cypraea "mortoni" of Gabb, 1861]: SCHILDER, 1958: 162.

Cypraea cf. C. mortoni Gabb, 1860: Owens et al., 1970:42. Not Cypraea mortoni Gabb, 1860.

Bernaya (Bernaya) burlingtonensis (Schilder, 1932): SCHIL-DER & SCHILDER, 1971:26, 101.

Type material: Holotype, ANSP 13537. The holotype measures 16.5 mm in length, 12.9 mm in width, and 9.6 mm in height.

Type locality: Burlington County, New Jersey. Upper Cretaceous (upper Campanian), Mt. Laurel-Navesink Formation.

Remarks: Bernaya (B.) burlingtonensis is represented by at least three specimens. An internal mold was figured by WHITFIELD (1892a, b) as Cypraea (Aricia) mortoni Gabb, 1860. Based upon a comparison to the ANSP specimen, this is the holotype. A second specimen was illustrated by WELLER (1907) as Cypraea mortoni Gabb from Atlantic Highlands, Monmouth County, New Jersey. A third specimen was collected from the Upper Cretaceous (Campanian) Marshalltown Formation (USGS loc. 17702) by C. W. Carter (Owens et al., 1970) near the Chesapeake and Delaware Canal, New Castle County, Delaware. SCHILDER (1932) separated these Campanian specimens—previously identified with Cypraea mortoni, the Maastrichtian species—based on a similar, but less globose, internal mold from Prairie Bluff, Alabama.

Bernaya (Bernaya) crawfordcatei Groves, sp. nov.

(Figures 17, 18)

Diagnosis: A *Bernaya* of large size, anterior and posterior canals deep, spire of medium height, fossula smooth concave, anterior and posterior terminal ridges prominent extending to margins.

Description: Shell large, somewhat constricted anteriorly; maximum height and width posterior to center; spire of medium height, partially covered; dorsum somewhat flattened; aperture wide, slightly S-shaped; denticulation coarse, with smooth interstices, outer lip with 16 teeth that become stronger posteriorly; outer lip with prominent anterior and posterior terminal ridges extending to anterior and posterior margins; posterior terminal ridge extending

to base of spire; anterior terminal ridge forming slight marginal callus.

Comparison: The new species most similar to Bernaya (Protocypraea) gualalaensis (ANDERSON, 1958:176, pl. 63, fig. 2-2b) from the Upper Cretaceous (lower Maastrichtian), Gualala Group, Mendocino County, California. Bernaya (B.) crawfordcatei differs from B. (P.) gualalaensis by its larger size, coarser denticulation, wider base, terminal ridges that do not extend onto the spire, slight anterior marginal callus, deeper anterior and posterior canals, and a gently sloping anterior profile.

Discussion: Post-depositional crushing has damaged the fossula and inner lip dentition. Generic and subgeneric assignment are based on its large size, wide aperture, deep anterior and posterior terminal canals, and spire of medium height. *Bernaya (B.) crawfordcatei* is much larger than other North American Cretaceous cypraeaceans and exceeds the next largest species, *B. (Protocypraea) gualalaensis* (Anderson, 1958), by 22 mm in length.

Material: The new species is represented by two specimens. The holotype is slightly crushed, but otherwise well preserved. A second specimen is a poorly preserved internal mold with minor amounts of original shell material.

Type material: Holotype, SDSNH 33998. The holotype measures 72.9 mm in length, 45.8 mm in width, and 30.2 mm in height.

Type locality: SDSNH loc. 3392, near Carlsbad, northern San Diego County, southern California. Upper Cretaceous (Campanian/Maastrichtian), Point Loma Formation.

Etymology: The species is named in honor of the late Crawford N. Cate, in recognition of his valuable contributions to cypraeacean studies.

Subgenus Protocypraea Schilder, 1927

Type species: Eocypraea orbignyana Vredenburg, 1920, by original designation. Upper Cretaceous (Turonian through Santonian), Trichinopoly Group, Kullygoody, southern India.

Diagnosis: Shell small to medium in size, shape moderately pyriform, somewhat constricted anteriorly, fossula smooth, concave, wide.

Bernaya (Protocypraea) argonautica (Anderson, 1958)

(Figures 19, 20)

Erato vergahoörensis [sic] (?) Stol.[iczka, 1867]: ANDERSON, 1902:75-76, pl. 9, figs. 181, 182. Not Erato veraghoorensis Stoliczka, 1867 [=Bernaya (P.) veraghoorensis]. Cypraea argonautica ANDERSON, 1958:177, pl. 21, fig. 4-4a. Bernaya (Protocypraea) argonautica (Anderson, 1958): SCHILDER & SCHILDER, 1971:26, 96.

Type material: Holotype, CAS 61856.05 [ex CAS 42]. The holotype is a partially pyritized specimen that mea-

sures 21.5 mm in length, 19 mm in width, and 13.6 in height. The holotype was damaged in the 1906 San Francisco fire, but was recovered and preserved in the CAS Type Collection as CAS 42 (ANDERSON, 1958).

Type locality: CAS loc. 61856 [ex CAS loc. 445-A], Fitch Ranch (formerly Smith Ranch), 3.2 km west of Phoenix, Jackson County, Oregon. Upper Cretaceous (Cenomanian or lower Turonian) (L. R. Saul, 1989, personal communication), Blue Gulch Member, Hornbrook Formation.

Remarks: Two specimens of Bernaya (P.) argonautica from LACMIP loc. 10903 are from the Turonian, near Ashland, Jackson County, Oregon. Although similar, B. (P.) veraghoorensis (Stoliczka, 1867) from southern India is more elongate than B. (P.) argonautica, and is treated as a separate species.

Bernaya (Protocypraea) berryessae (Anderson, 1958)

(Figures 21, 22)

Cypraea berryessae Anderson, 1958:176, pl. 63, fig. 2-2b. Bernaya (Protocypraea) berryessae (Anderson, 1958): Schilder & Schilder, 1971:26, 99.

Type material: Holotype, CAS 31918.02 [ex CAS 10677]. The holotype measures 18 mm in length, 13.1 mm in width, and 9.8 mm in height.

Type locality: CAS loc. 31918, Thompson Canyon area, Yolo County, northern California. Upper Cretaceous (Turonian), Yolo Formation (POPENOE et al., 1987).

Remarks: Two well preserved topotypes were also examined.

Bernaya (Protocypraea) gualalaensis (Anderson, 1958)

(Figures 23-26)

Cypraea gualalaensis Anderson, 1958:176, pl. 62, fig. 8-8a. Bernaya (Protocypraea) kayei gualalaensis (Anderson, 1958): Schilder & Schilder, 1971:26, 120. Cypraea guadelensis [sic] Anderson, 1958: SUNDBERG & RINEY, 1984:105, fig, 3, no. 6.

Type material: Holotype, CAS 61918.01 [ex CAS 10679]. The holotype measures 50.2 mm in length, 32.4 mm in width, and 22.1 mm in height.

Type locality: CAS loc. 61918 [ex S. G. Clark loc. 251], near Gualala, Mendocino County, California. Upper Cretaceous (lower Maastrichtian), Gualala Group.

Remarks: This species is represented by a somewhat well preserved holotype and 23 specimens from the Upper Cretaceous (Campanian/Maastrichtian), Point Loma Formation, SDSNH locs. 3162, 3162-A, 3162-B, 3162-M, 3392, 3405, and 3454 near Carlsbad, San Diego County, California. The specimen figured by SUNDBERG & RINEY (1984:105, fig. 3, no. 6), SDSNH 25947, measures 36.7

mm in length, 22.3 mm in width, and 19.4 mm in height. Another specimen from Carlsbad (Figures 25, 26) measures 38.4 mm in length, 23.6 mm in width, and 19 mm in height. The Carlsbad specimens are excellently preserved and display original shell material. Bernaya (Protocypraea) kayei (Forbes, 1846) from southern India, is similar to B. (P.) gualalaensis but is more globose and less elongate, and is treated here as a separate species.

Bernaya (Protocypraea) mississippiensis Groves, sp. nov.

(Figures 27, 28)

Bernaya (s.l.) new species: DOCKERY, 1988:19, fig. 3.

Diagnosis: Pyriform *Protocypraea*, anterior and posterior basal terminal ridges prominent, fossula, concave, smooth.

Description: Shell moderately inflated, slightly elongate, of small size, constricted anteriorly; spire covered, dorsum moderately arched; maximum height near midpoint of shell; maximum width slightly posterior of center; aperture slightly S-shaped, denticulation fine with smooth interstices, outer lip with 20 teeth, inner lip with 17 teeth; fossula smooth and concave; all surfaces smooth and glossy; anterior and posterior basal terminal ridges prominent; anterior and posterior terminal canals deep.


Comparison: The new species is most similar to Bernaya (Protocypraea) rineyi sp. nov. from the Upper Cretaceous (Campanian/Maastrichtian), Point Loma Formation, San Diego County, southern California, and to Eocypraea newboldi (Forbes, 1846:134, pl. 12, fig. 121) from the Upper Cretaceous (Turonian through Santonian) Trichinopoly Group of southern India. Bernaya (P.) mississippiensis differs from both in having more numerous apertural teeth, deeper anterior and posterior terminal canals, a less inflated dorsum, and prominent anterior and posterior basal terminal ridges.

Discussion: The excellent preservation allows for unequivocal generic and subgeneric assignment. *Bernaya* (*P.*) *mississippiensis* is quite different from other Cretaceous cypraeids from the Gulf Coast region of the United States and is the first cypraeacean species reported from the upper reaches of the Mississippi Embayment (DOCKERY, 1988).

Material: Represented by the well preserved holotype and a sub-adult paratype, both of which display original shell material.

Type material: Holotype USNM 446797, paratype USNM 446798. The holotype measures 21.5 mm in length, 13.7 mm in width, and 9.8 mm in height. The paratype measures 15.9 mm in length, 10.5 mm in width, and 8.4 mm in height.

Type locality: MGS loc. 129, northern Lee County, Mississippi. The holotype and paratype were collected from the Upper Cretaceous (Campanian), "Chapelville fossiliferous horizon" within the Tupelo Tongue sequence of the Coffee Formation near Chapelville, Mississippi.



Etymology: This species is named after the state of Mississippi.

Bernaya (Protocypraea) rineyi Groves, sp. nov.

(Figures 29, 30)

Diagnosis: Pyriform *Protocypraea*, anterior and posterior canals shallow, aperture slightly S-shaped, fossula, smooth, concave

Description: Shell inflated-pyriform, of small size, constricted anteriorly; spire nearly covered; dorsum highly arched; maximum height near midpoint of shell; maximum width posterior of center; aperture slightly S-shaped, narrowing near midpoint and widening toward anterior end; denticulation coarse with smooth interstices, outer lip with 13 teeth that increase in strength posteriorly, inner lip with 12 teeth; fossula concave, smooth, wide; anterior and posterior terminal canals shallow; all surfaces smooth and glossy.

Comparison: The new species is most similar to *Bernaya* (*Protocypraea*) berryessae (Anderson, 1958:176, pl. 65, fig. 2–2b) from the lower Upper Cretaceous (Turonian) of Yolo County, California, but differs from the latter by its smaller size, wider, slightly S-shaped aperture, shallower anterior and posterior canals, and fewer teeth on the outer and inner lips.

Discussion: The excellent preservation displayed in the holotype allows for unequivocal generic and subgeneric assignments. Not only is *Bernaya* (*Protocypraea*) *rineyi* different from all other Cretaceous cypraeaceans from North America, but it is much younger than any similar species.

Material: Six specimens include the excellently preserved complete holotype, four poorly preserved crushed, incomplete specimens, and a single posterior fragment. All specimens appear to display original shell material.

Type material: Holotype, SDSNH 34008. The holotype measures 12.3 mm in length, 9.1 mm in width, and 7.1 mm in height.

Type locality: The holotype is from SDSNH loc. 3392 and the other specimens are from SDSNH locs. 3162-B and 3392. All of the specimens were collected from the Upper Cretaceous (Campanian/Maastrichtian), Point Loma Formation, near Carlsbad, northern San Diego County, California.

Etymology: This species is named after Bradford O. Riney (SDSNH) who collected not only the holotype, but numerous important fossils from southern California and northern Baja California, Mexico.

Family OVULIDAE Fleming, 1828
Subfamily EOCYPRAEINAE Schilder, 1924

Genus Eocypraea Cossmann, 1903

Type species: Cypraea inflata Lamarck, 1802, by original designation. Middle Eocene (Lutetian-Bartonian Stages), Paris Basin, France.

Diagnosis: Inflated-pyriform shell of small to medium size; spire involute; narrow elongate aperture; fossula broad, smooth, concave.

Subgenus Eocypraea s.s.

Eocypraea (Eocypraea) louellae Groves, sp. nov.

(Figures 31, 32)

Diagnosis: An *Eocypraea* with highly inflated shell, coarse denticulation, and slightly S-shaped aperture.

Description: Shell highly inflated, of small size, constricted anteriorly; spire partially covered; dorsum highly arched; maximum height slightly posterior of center; maximum width posterior of center; aperture slightly S-shaped; denticulation coarse with smooth interstices; outer lip with two teeth; fossula smooth, concave; all surfaces smooth, glossy; posterior columella highly inflated; anterior and posterior terminal canals shallow.

Comparison: The new species is most similar to *Eocypraea* newboldi (FORBES, 1846:134, pl. 12, fig. 21) from Upper Cretaceous (Turonian through Santonian), Trichinopoly

Explanation of Figures 19 to 34

Figures 19, 20. Bernaya (Protocypraea) argonautica (Anderson, 1958), holotype, CAS 61856.05, from CAS loc. 61856, ×2.0. Figures 21, 22. Bernaya (Protocypraea) berryessae (Anderson, 1958), holotype, CAS 31918.02, from CAS loc. 31918, ×2.0. Figures 23, 24. Bernaya (Protocypraea) gualalaensis (Anderson, 1958), holotype, CAS 61918.01, from CAS loc. 61918, ×1.0. Figures 25, 26. Bernaya (Protocypraea) gualalaensis (Anderson, 1958), hypotype, SDSNH 33995, from SDSNH loc. 3405, ×1.3. Figures 27, 28. Bernaya (Protocypraea) mississippiensis sp. nov., holotype, USNM 446797, from MGS loc. 129, ×2.5. Figures 29, 30. Bernaya (Protocypraea) rineyi sp. nov., holotype, SDSNH 34008, from SDSNH loc. 3392, ×3.9. Figures 31, 32. Eocypraea (Eocypraea) louellae sp. nov., holotype, LACMIP 8281, from LACMIP loc. 28757, ×3.0. Figures 33, 34. Eocypraea (Eocypraea) mortoni (Gabb, 1860), holotype, ANSP 13535, from Prairie Bluff, Alabama, ×2.0.

Group, southern India, but differs from the latter by its highly inflated posterior columella, coarser denticulation, less sinuous aperture, and larger size.

Discussion: Good preservation of the holotype permits unequivocal generic and subgeneric assignments. *Eocypraea louellae* differs from all other Cretaceous cypraeaceans of North America, and is the earliest known ovulid from the Western Hemisphere.

Material: This species is represented by the well preserved holotype that displays original shell material. A second specimen from the Upper Cretaceous (Cenomanian to Turonian) Hornbrook Formation of Jackson County, Oregon, UCLA loc. 7288, is an internal mold with minor amounts of original shell material.

Type material: Holotype LACMIP 8281. The holotype measures 15.5 mm in length, 12.3 mm in width, and 9.7 mm in height.

Type locality: LACMIP loc. 28757, Putah Creek area of Thompson Canyon, Yolo County, northern California. Upper Cretaceous (Turonian), Yolo Formation.

Etymology: This species is named for LouElla R. Saul (LACMIP) in recognition of her numerous important contributions to Cretaceous and Tertiary molluscan paleontology.

Eocypraea (Eocypraea) mortoni (Gabb, 1860)

(Figures 33, 34)

C.[ypraea] mortoni GABB, 1860:391, pl. 68, fig. 9 [not fig. 8]. Cypraea mortoni Gabb, 1860: GABB, 1861:104 [in part]; MEEK, 1864:19 [in part]; WELLER, 1907:722 [in part]; WHITNEY, 1928:154 [in part]; RICHARDS, 1968:162.

Eocypraea (Eocypraea) mortoni (Gabb, 1860): SCHILDER, 1932: 213; SCHILDER, 1941:102; SCHILDER & SCHILDER, 1971: 67, 135.

Type material: Holotype, ANSP 13535. The holotype measures 17.4 mm in length, 13.9 mm in width, and 11.9 mm in height.

Type locality: Prairie Bluff, Wilcox County, Alabama. Upper Cretaceous (Maastrichtian), Prairie Bluff Formation.

Remarks: Eocypraea mortoni is represented by a single poorly preserved internal mold that displays few identifiable shell characters. Schilder (1932) separated material from Prairie Bluff, Alabama, and Burlington County, New Jersey, assigning those from New Jersey to Palaeocypraea burlingtonensis. Eocypraea mortoni is more globose than Bernaya (Protocypraea) burlingtonensis.

ACKNOWLEDGMENTS

Those who helped in this project are gratefully acknowledged. Bradford O. Riney and Thomas A. Deméré (SDSNH) collected and arranged for the loan of unde-

scribed material from the Point Loma Formation. David T. Dockery III (MGS) loaned undescribed material from Mississippi and supplied stratigraphic information. Peter U. Rodda and Michael G. Kellogg (CAS), Thomas E. Bolten (GSC), Elana Benamy (ANSP), and Jann Thompson (USNM) kindly loaned type material from their respective collections. Luc Dolin, St. Denis, France, loaned specimens of Bernaya for comparative purposes. David Dombrowski (New Jersey Geological Survey) and Dorothy Windish (Delaware Geological Survey) provided copies of obscure references. LouElla R. Saul (LACMIP) critically reviewed the manuscript, generously shared her knowledge of Cretaceous faunal and stratigraphic relationships, provided access to the Los Angeles County Museum of Natural History Invertebrate Paleontology collection, loaned undescribed material, expertly cleaned the matrix from apertures of several specimens, and patiently and enthusiastically answered dozens of questions. Mark V. Filewicz, Sarah L. Downs, and David R. Vork of Unocal Corporation, Ventura California, analyzed a sediment sample for microfossil content. Jennifer Edwards and Don McNamee (Los Angeles County Museum of Natural History, Research Library) assisted in locating rare references. Richard L. Squires (California State University, Northridge), James H. McLean (Los Angeles County Museum of Natural History, Malacology Section), and George L. Kennedy (LACMIP) critically reviewed the manuscript and added valuable comments and suggestions. The evaluations of two anonymous reviewers greatly enhanced this paper.

LITERATURE CITED

Anderson, F. M. 1902. Cretaceous deposits of the Pacific coast. Proceedings of the California Academy of Sciences, Ser. 3, 2(1):1-154, 3 figs., 12 pls.

Anderson, F. M. 1958. Upper Cretaceous of the Pacific coast. Geological Society of America, Memoir 71. 378 pp. 75 pl.

ANDERSON, F. M. & G D. HANNA. 1935. Cretaceous geology of lower California. Proceedings of the California Academy of Sciences, Ser. 4, 23(1):1–34, pls. 1–11.

BANNON, J. L., D. J. BOTTJER, S. P. LUND & L. R. SAUL. 1989. Campanian/Maastrichtian stage boundary in southern California: resolution and implications for large-scale depositional patterns. Geology 17(1):80-83, figs. 1-4.

BOLTEN, T. E. 1965. Catalogue of type invertebrate fossils of the Geological Survey of Canada. Vol. 2. Department of Mines and Technical Surveys: Ottawa, Ontario, Canada. 344 pp.

Burgess, C. M. 1970. The living cowries. A. S. Barnes and Company: New York. 389 pp., numerous unnumbered figs., 44 pls.

Burgess, C. M. 1985. Cowries of the world. Seacomber Publications: Cape Town, South Africa. xiv + 289 pp., numerous unnumbered figs., 20 pls.

CAMPBELL, J. H. 1892. An important discovery—a new fossil *Cypraea*. The Nautilus 6(5):50-51.

CAMPBELL, J. H. 1893. Description of a new fossil *Cypraea*. The Nautilus 7(5): 52, pl. 2.

CAZENAVETTE, B. 1846. Descriptions de deux nouvelles coquilles. Actes Société Linnéenne Bourdeaux 14:115-118.

- Соок, G. H. 1868. Geology of New Jersey. Newark, New Jersey. 899 pp.
- COSSMANN, A. E. M. 1903. Essais de paléoconchologie comparée. Vol. 5. Privately published: Paris. 213 pp., 8 pls.
- DESHAYES, G. P. 1824-1837. Description des coquilles fossiles des environs de Paris. 2:499-814, pls. 77-101.
- DOCKERY, D. T., III. 1988. Bulletin on Upper Cretaceous gastropods in progress at Mississippi Bureau of Geology. Mississippi Geology 9(2):18-19, figs. 1-3.
- DOCKERY, D. T., III & S. P. JENNINGS. 1988. Stratigraphy of the Tupelo Tongue of the Coffee Sand (Upper Campanian), northern Lee County, Mississippi. Mississippi Geology 9(1): 1–7, figs. 1–3.
- FLEMING, J. 1828. A history of British animals.... Bell and Bradfute: Edinburgh, Scotland. xxiii + 565 pp.
- FORBES, E. 1846. Report on the fossil Invertebrata from southern India, collected by Mr. Kaye and Mr. Cunliffe. Transactions of the Geological Society of London, Ser. 2, 7:97–174, pls. 7–19.
- GABB, W. M. 1860. Descriptions of new species of American Tertiary and Cretaceous fossils. Journal of the Academy of Natural Sciences of Philadelphia 4:375-406, pls. 67-69.
- GABB, W. M. 1861. Synopsis of the Mollusca of the Cretaceous formation, including the geographical and stratigraphical range and synonymy. Proceedings of the American Philosophical Society 8:57-257.
- Gaskoin, J. S. 1843. New species of *Cypraea*. Proceedings of the Zoological Society of London 11:23-25.
- Gaskoin, J. S. 1848. Description of new species of the genus *Cypraea*. Proceedings of the Zoological Society of London 16:90-98.
- GROOT, J. J., D. M. ORGANIST & H. G. RICHARDS. 1954. Marine Upper Cretaceous formations of the Chesapeake and Delaware Canal. Bulletin of the Delaware Geological Survey 3:1-62, pls. 1-7.
- INGERSOL, R. V., E. I. RICH & W. R. DICKINSON. 1977. Great Valley Sequence, Sacramento Valley. Geological Society of America, Cordilleran Section, Field trip. 72 pp., 15 figs., 3 pls.
- INGRAM, W. M. 1942. Type fossil Cypraeidae of North America. Bulletins of American Paleontology 27(104):95–123, pls. 8–11.
- INGRAM, W. M. 1947a. Fossil and Recent Cypraeidae of the western regions of the Americas. Bulletins of American Paleontology 31(120):47-125, pls. 5-7.
- INGRAM, W. M. 1947b. Check list of the Cypraeidae occurring in the Western Hemisphere. Bulletins of American Paleontology 31(122):141-161.
- JOHNSON, C. W. 1905. Annotated list of the types of invertebrate Cretaceous fossils in the collection of the Academy of Natural Sciences of Philadelphia. Proceedings of the Academy of Natural Sciences of Philadelphia 57:4–28.
- JOUSSEAUME, F. P. 1884. Étude sur la famille des Cypraeidae. Bulletin de la Société Zoologique de France 9:81-100.
- Kennedy, M. P. & G. W. Moore. 1971. Stratigraphic relations of upper Cretaceous and Eocene formations, San Diego coastal area, California. American Association of Petroleum Geologists Bulletin 55(5):709-722, figs. 1-8.
- Kirby, J. M. 1943. Upper Cretaceous stratigraphy of west side of Sacramento Valley south of Willows, Glenn County, California. American Association of Petroleum Geologists Bulletin 27(3):279-305, figs. 1-8.
- LAMARCK, J. B. P. A. DE M. DE. 1802. Mémoires sur les fossiles des environs de Paris. Annales du Muséum National d'Histoire Naturelle 1:383-391 [reprinted by Paleontological Research Institution: Ithaca, New York, 1978].

- LOCH, J. D. 1989. A new genus of aporrhaid gastropod from southern California. Journal of Paleontology 63(5):574-577, figs. 1-4.
- MEEK, F. B. 1864. Check list of invertebrate fossils of North America. Cretaceous and Jurassic. Smithsonian Miscellaneous Collection. 7(177):1-40.
- Owens, J. P., J. P. Minard, N. F. Sohl & J. F. Mello. 1970. Stratigraphy of the outcropping post-Magothy Upper Cretaceous formations in southern New Jersey and northern Delmarva Peninsula, Delaware and Maryland. U.S. Geological Survey, Professional Paper 674:1-60, figs. 1-24.
- POPENOE, W. P. & L. R. SAUL. 1987. Evolution and classification of the Late Cretaceous-Early Tertiary gastropod *Perissitys*. Natural History Museum of Los Angeles County, Contributions in Science 380:1-37, figs. 1-182.
- POPENOE, W. P., L. R. SAUL & T. SUSUKI. 1987. Gyrodiform gastropods from the Pacific coast Cretaceous and Paleocene. Journal of Paleontology 61(1):70-100, figs. 1-7.
- RAFINESQUE, C. S. 1815. Analyse de la nature, ou tableau de l'univers et des corps organisés. Palermo. 224 pp.
- RICHARDS, H. G. 1968. Catalogue of invertebrate fossil types at the Academy of Natural Sciences of Philadelphia. Academy of Natural Sciences of Philadelphia, Special Publication 8:1-222.
- RICHARDS, H. G. & R. C. RAMSDELL. 1962. Gastropoda. Pp. 1–98, pls. 47–94. *In:* H. G. Richards *et al.* (eds.), The Cretaceous fossils of New Jersey. New Jersey Bureau of Geology and Topography, Paleontology Series, Bulletin 61(2).
- RICHARDS, H. G. & E. SHAPIRO. 1963. An invertebrate macrofauna from the Upper Cretaceous of Delaware. Delaware Geological Survey, Report of Investigation 7:1-37, figs. 1-3, pls. 1-4.
- SAFFORD, J. M. 1864. On the Cretaceous and superior formations of west Tennessee. American Journal of Science, Ser. 2, 37(111):360-371, figs. 1-2.
- SCHILDER, F. A. 1924. Systematischer Index der rezenten Cypraeidae. Archiv für Naturgeschichte 90A(4):179-214.
- SCHILDER, F. A. 1927. Revision der Cypraeacea (Moll., Gastr.). Archiv für Naturgeschichte 91A(10):1-171.
- Schilder, F. A. 1928. Die Cypraeacea des Daniums von Dänemark und Schonen. Danmark geologiske Undersøgelse, Ser. 4, 2(3):1-29, 16 figs.
- Schilder, F. A. 1932. Cypraeacea. *In:* W. Quenstedt (ed.), Fossilium Catalogus, I: Animalia, pt. 55. W. Junk: Berlin. 276 pp.
- Schilder, F. A. 1941. Verwandeschaft und Verbreitung der Cypraeacea. Archiv für Molluskenkunde 73(2/3):57-129, figs. 8-9.
- Schilder, F. A. 1958. Die Typen der von mir benannten Cypraeacea. Archiv für Molluskenkunde 87(4/6):157-179.
- SCHILDER, F. A. 1963. Further remarks on two rare cowrie species (Gastropoda). The Veliger 5(4):125-128.
- SCHILDER, M. & F. A. SCHILDER. 1971. A catalogue of living and fossil cowries. Institut Royal des Sciences Naturelles de Belgique, Mémoire 85. 246 pp.
- SCHLOTHEIM, E. F. 1820–1823. Die Petrefactenkunde auf ihrem jetzigen Standpunkte durch die Beschreibung seiner Sammlung versteinerter und fossilier überreste des Theirund Pflanzenreichs der Vorwelt erläutert, Becker'schen Buchhandlung, Gotha. lxii + 437 pp. Atlas: pls. 15–29 [1820]; pls. 1–21 [1822]; pls. 22–37 [1823].
- SHAW, H. O. N. 1909. Notes on the genera *Cypraea* and *Trivia*. Proceedings of the Malacological Society of London 8(5): 288-313, figs. 1-2, pls. 12-13.
- SLITER, W. V. 1968. Upper Cretaceous foraminifera from southern California and northwestern Baja California, Mex-

- ico. University of Kansas Paleontological Contributions, Protozoa, Article 7:1-141 pp., figs. 1-9, pls. 1-24.
- SOHL, N. F. 1971. North American Cretaceous biotic provinces delineated by gastropods. Pp. 1610-1637, figs. 1-13. In: E. L. Yochelson (ed.), Proceedings of the North American Paleontological Congress. Vol. 2, Pt. L. Allen Press: Lawrence, Kansas.
- SOWERBY, G. B. 1846. Description of a new species of cowry. Proceedings of the Linnean Society of London 1:314.
- STEFANO, G. 1882. Nuove specie Titoniche. Naturalista Siciliano 1(4):73-76, pl. 4.
- STEPHENSON, L. W. 1941. The larger invertebrate fossils of the Navarro Group of Texas. University of Texas Publication 4101:1-641, pls. 1-95.
- STEPHENSON, L. W. 1948. Cypraea corsicanana, new name for Cypraea gracilis Stephenson, preoccupied. Journal of Paleontology 22(5):642.
- STOLICZKA, F. 1867-1868. Cretaceous fauna of southern India. Vol. II. Gastropoda. Paleontologica Indica, Ser. V, 2:xiii + 498, pls. 1-28.
- SUNDBERG, F. A. & B. O. RINEY. 1984. Preliminary report on the upper Cretaceous macro-invertebrate faunas near Carlsbad, California. Pp. 103–107, figs. 1–4. *In:* P. L. Abbott (ed.), Upper Cretaceous depositional systems, southern California–northern Baja California, Pacific Section. Society of Economic Paleontologists and Mineralogists: Los Angeles, California.
- VREDENBURG, E. W. 1920. Classification of the Recent and fossil Cypraeidae. Records of the Geological Survey of India 2(1):65-152.
- WALLS, J. G. 1979. Cowries. 2nd ed., revised. T. F. H. Publications: Neptune, New Jersey. 286 pp., numerous unnumbered figs.
- WEINZETTL, V. 1910. Gastropoda ceského krídového útvaru. Palaeontographica Bohemiae 8:1-56, pls. 1-6.
- Weller, S. 1907. A report on the Cretaceous paleontology of New Jersey. Geological Survey of New Jersey 4:1-1107, pls. 1-111.
- WENZ, W. 1941. Superfamilia Cypraeacea. Pp. 949-1014, figs. 2765-2910. In: O. H. Schindewolf (ed.), Handbuch der Paläozoologie, Band 6, Prosobranchia, Teil 5. Gebrüder Borntraeger: Berlin.
- WHITEAVES, J. F. 1895. On some fossils from the Nanaimo Group of the Vancouver Cretaceous. Transactions of the Royal Society of Canada, Ser. 2, 1(4):119-133, pls. 1-3.
- WHITEAVES, J. F. 1903. On some additional fossils from the Vancouver Cretaceous, with a revised list of the species therefrom. Canadian Geological Survey, Mesozoic Fossils 1(5): 309-416, pls. 1-51.
- WHITFIELD, R. P. 1892a, b. Gasteropoda and Cephalopoda of the Raritan Clays and Greensand Marls of New Jersey. U.S. Geological Survey, Monograph 18:1-402, pls. 1-50 [also issued in same format as: New Jersey Geological Survey, Paleontology Series, Vol. 2].
- WHITNEY, F. L. 1928. Bibliography and index of North American Mesozoic Invertebrata. Bulletins of American Paleontology 12(48):47-494.

APPENDIX

Localities Cited

CAS loc. 1345, Texas Springs, 3.2 km E of Horsetown on road leading to Centerville, SW side of road, SW ¼ sec. 28, T31N, R5W, MDBM, Redding Quad, Shasta

- Co., Calif. Coll.: F. M. Anderson. Lower Cretaceous (Albian), Budden Canyon Formation.
- CAS loc. 31918, Thompson Creek, 182.9 m W and 365.8 m N of SE ¼ sec. 20, T8N, R2W, MDBM, Monticello Dam Quad, Yolo Co., Calif. Coll.: W. E. Kennett, 1943. Just above base of Upper Cretaceous (Turonian), Yolo Formation.
- CAS loc. 61856 (ex CAS loc. 445-A), Fitch Ranch, 3.2 km W of Phoenix, 0.8 km S of Fitch's house, Medford Quad, Jackson Co., Oregon. Upper Cretaceous (Cenomanian/Turonian), Blue Gulch Member, Hornbrook Formation.
- CAS loc. 61918 (ex S. G. Clark loc. 251), near Gualala, sec. 27(?), T11N, R15W, MDBM, Gualala Quad, Mendocino Co., Calif. Coll.: S. G. Clark. Upper Cretaceous (Maastrichtian), Gualala Group.
- LACMIP loc. 28757, Thompson Creek, 640.5 m E of Napa-Yolo Co. line, 823.5 m N of Putah Creek, near mouth of small E flowing ravine, SE ¼ SE ¼ sec. 20, T8N, R2W, MDBM, Monticello Dam Quad, Yolo Co., Calif. Coll.: P. W. Reinhart. Upper Cretaceous (Turonian), Yolo Formation, 3425 m below top of exposed Chico Formation.
- LACMIP loc. 10903 (ex CIT loc. 1622), near Ashland, along irrigation ditch 45.7-61 m above and to the SW of the Southern Pacific RR tracks at a point 6.43 km SE of U.S. Highway 99 bridge over Ashland Creek, Ashland, Jackson Co., Oregon, near midpoint of W boundary sec. 24, T39S, R1E, WBM, Medford Quad, Oregon. Coll.: W. P. Popenoe and W. A. Findlay, September 1933. Upper Cretaceous (Turonian), Hornbrook Formation.
- MGS loc. 129, Chapelville area, 1464 m NE of town on State Highway 348, NE ¼ NE ¼ sec. 29, T7S, R7E, CBM, Ratliff Quad, Lee Co., Miss. Coll.: D. T. Dockery III. Upper Cretaceous (Campanian), "Chapelville fossiliferous horizon" within the Tupelo Tounge sequence of the Coffee Formation.
- SDSNH loc. 3162, Carlsbad area, locality (now covered by Faraday Avenue) was exposed during development of Carlsbad Research Center, SW of El Camino Real, S of Letterbox Canyon and N of Palomar Airport, 33°08′02″N, 117°16′41″W, San Luis Rey Quad, San Diego Co., Calif. Coll.: B. O. Riney, T. A. Deméré, and M. A. Roeder, March-May 1982. Upper Cretaceous (Campanian/Maastrichtian), Point Loma Formation.
- SDSNH loc. 3162-A, Carlsbad area, at the base of stratigraphic section measured at SDSNH loc. 3162, approximately 6.1 m below a calcareous marker bed. Coll.: B. O. Riney, T. A. Deméré, and M. A. Roeder, March-May 1982. Upper Cretaceous (Campanian/Maastrichtian), Point Loma Formation.
- SDSNH loc. 3162-B, Carlsbad area, 2.1-3.9 m below a calcareous marker bed in measured stratigraphic section at SDSNH loc. 3162. Coll.: B. O. Riney, T. A. Deméré, and M. A. Roeder, March-May 1982. Upper Creta-

- ceous (Campanian/Maastrichtian), Point Loma Formation.
- SDSNH loc. 3162-M, Carlsbad area, near top of exposed stratigraphic section measured at SDSNH loc. 3162. Coll.: B. O. Riney, T. A. Deméré, and M. A. Roeder. Upper Cretaceous (Campamian/Maastrichtian), Point Loma Formation.
- SDSNH loc. 3392, Carlsbad area, N of Palomar Airport, roadcut along W side of College Blvd., approximately 424 m S of intersection with El Camino Real, 33°08′21″N, 117°17′02″W, San Luis Rey Quad, San Diego Co., Calif. Coll.: SDSNH field party May 1987. Upper Cretaceous (Campanian/Maastrichtian), Point Loma Formation.
- SDSNH loc. 3405, Carlsbad area, N of Palomar Airport, excavation for College Blvd., approximately 242–485 m S of intersection with El Camino Real, 33°08′21″N, 117°17′02″W, San Luis Rey Quad, San Diego Co., Calif. Coll.: B. O. Riney, M. A. Roeder, and R. Q. Gutzler, April–May 1987. Upper Cretaceous (Campanian/Maastrichtian), Point Loma Formation.
- SDSNH loc. 3454, Carlsbad area, N of Palomar airport, excavation for College Blvd., approximately 153 m N of College Blvd. and Faraday Ave. intersection, 33°08′11″N, 117°17′02″W, San Luis Rey Quad, San Diego Co., Calif. Coll.: B. O. Riney and M. A. Roeder, April–May 1987. Upper Cretaceous (Campanian/Maastrichtian), Point Loma Formation.

- UCLA loc. 7288, Bellinger Hill area, large block displaced to S side of Bellinger Lane and about 0.19 km E of crest of Bellinger Hill by road improvement, approximately 793 m N and 884 m E of NE corner sec. 5, T38S, R2W, in parcel 92, T37S, R2W, WBM, Medford Quad, Jackson Co.. Oregon. Coll.: W. P. Popenoe, R. B. Saul, L. R. Saul, R. B. Saul, and R. L. Saul, 17 June and 23 August 1975. Upper Cretaceous (Cenomanian), Osburger Gulch Sandstone Member, Hornbrook Formation.
- USGS loc. 518, bank of Postoak Creek at N edge of Corsicana, Navarro Co., Texas: approximately same as USGS loc. 17012. Coll.: C. A. White and C. B. Boyle, 1890; G. Scott, 1935. Upper Cretaceous (Maastrichtian), Nacatoch Sand, Navarro Group.
- USGS loc. 761, near Kaufman on W facing slope of Kings Creek valley, 0.8 km from courthouse where wagon road goes down to Kings Creek, and along E side of creek for 4.8 km S of Kaufman, Kaufman Co., Texas; approximately same as USGS loc. 7545. Coll.: T. W. Stanton, 1890; L. W. Stephenson, 1911. Upper Cretaceous (Maastrichtian), Nacatoch Sand, Navarro Group.
- USGS loc. 17702, S side of Chesapeake and Delaware Canal, 91.5 m W of Conrail's Chesapeake and Delaware Canal bridge, northern Delaware. Coll.: C. W. Carter, 1935–37. Upper Cretaceous (Campanian), Marshalltown Formation.